## Urban Tree Canopy in the PNW



Understanding the impacts of stormwater on frontline communities and how healthy urban forests can make a difference

#### **Panelists**

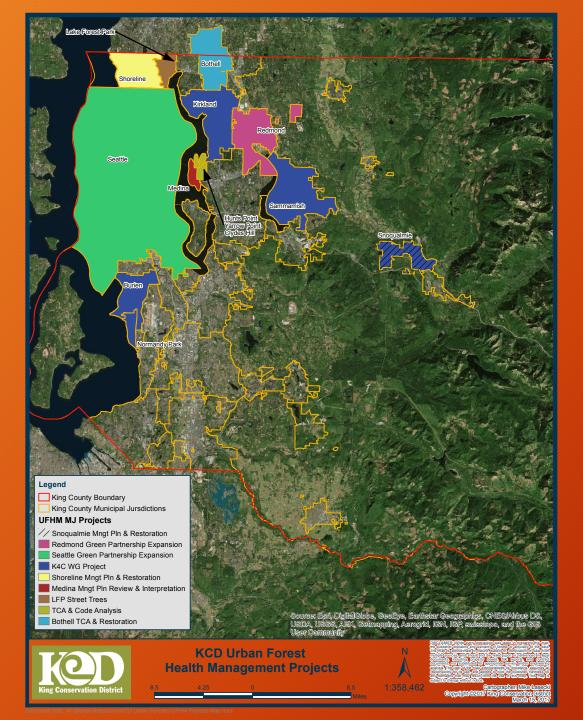
**Brandy Reed**, Intergovernmental Director, King Conservation District, *Facilitator* 

**Elizabeth Walker**, KCD Urban Forestry Program Co-coordinator

Ann Boyce, Sustainable Business Specialist, ECOSS

Andy Rheaume, Mayor, City of Bothell

Richard Gelb, Performance Measures Manager, King County Department of Natural Resources and Parks



KCD Urban Forestry partnerships

Elizabeth Walker, KCD



## EVERYONE CAN HELP!

We remove invasive plants and plant native trees and shrubs to keep our community natural areas healthy.

This is an active restoration site, please:

- Stay on trails.
- Keep dogs leashed.
- No dumping.

Learn how you can help restore this forest by checking out our volunteer information!

NEIGHBORHOOD STEWARD VOLUNTEER INFORMATION



FORT&RRA

PROJECT INFO: www.KCDHealthyForests.org

KCD - City of Redmond Urban Forestry partnership

#### SERVICES AND DELIVERABLES PROVIDED TO PARTICIPATING CITIES

#### Mapping, Assessment & Analysis, and Planning & Communications Tools

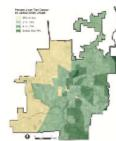
KCD will engage with the city using GIS and remote-sensing technologies to map current tree canopy and other land cover classes city-wide. The land cover data are processed through a complex GIS model to provide metrics for city-specified geographies. These assessment results and subsequent analyses are assembled in an illustrative factsheet, summary report and web-based planning software to support planning, community development, and urban forest management.

Utilize the most recent 1-meter resolution multispectral NAIP imagery and LiDAR data (preferred, if available) to map all tree canopy and other land cover classes on public and private property. Optionally, half-meter (0.5) satellite imagery can be purchased by the city.



Process the land cover data through a GIS model to provide metrics (area and percent cover) for each land cover class citywide and by 6 geographic scales (see sidebar). This will produce citywide maps of tree canopy and overall

land cover, summaries for each geography in an assessment spreadsheet, maps of canopy change



#### MAPPING

Conduct a detailed QA/QC GIS review and editing task yielding at least 92% overall accuracy for all land cover classes with a minimum mapping unit of 3x4 square meters.

Classes include tree canopy (generally above 15' in height/size), impervious surfaces (broken out by building, road, parking, etc. depending on available data sources from the city), low-lying herbaceous vegetation (grass, open space, shrub), barren soil / dry vegetation, and open water.

No field-based ground truthing of the land cover mapping is included. Instead, we use multiple imagery sources beyond the NAIP & LIDAR imagery to train the classification / OBIA process and to verify mapping accuracy including Google Street View, Google Maps/Earth, Bing, and city/county ortho imagery. This is especially important to distinguish tree canopy from shrub vegetation

Using available GIS data, areas deemed undesirable or unsuitable for increasing tree canopy will be compiled in order to remove them from the non-tree vegetation class to create the plantable spaces data layer. Our GIS technicians will manually map areas where data do not exist, such as the playing areas in golf courses and sports fields. This will create a "Possible Planting Areas" (PPA) data layer for analysis of priority planting areas.

#### DATA ANALYSIS

GIS assessment of land cover data metrics for the city boundary and up to 6 other geographies:

- Census block groups
- HUC-12 watershed (drainage areas)
- Land use (preferably county data for consistency across all KCD TCA cities with descriptions on each land use class)
- · Two additional chosen by the City

Delivery format in ESRI vector-based shapefile or geodatabase and raster-based TIFF or IMG for imagery and land cover with basic metadata Stormwater Benefits of Urban Canopy


Conduct additional analysis using I-Tree Hydro (USFS, https://www.itreetools.org/) to produce a baseline of canopy cover impacts on stormwater capacity using current land cover conditions and hydrology. Results will quantify and illustrate the hydrological impacts at the citywide scale and will be incorporated into the Tree Canopy Assessment report.

Develop a 1-page factsheet and a summary report (10-15 pages plus appendix) with sections on the purpose, methods, data sources, findings/ maps, and broad recommendations.

#### FACT SHEETS



REPORTS



Canopy Planner Online Software

Provide online canopy planning tools with the mapping and data to allow both the public and city departments to interactively track planting and management while exploring possible grow-out scenarios.

- The 'View' tool component of Canopy Planner allows users to easily choose a geographic scale and display % metrics or filter data with slider bars.
- 'Plan' is a GIS-based prioritization tool with designated weights on city-specified criteria (ex. existing tree canopy, plantable space, and stormwater priorities.
- The 'Grow' tool allows users to create canopy cover & planting scenarios in the map and save scenario reports.

To explore an example of these powerful tools, go to: https://pg-cloud.com/Columbus







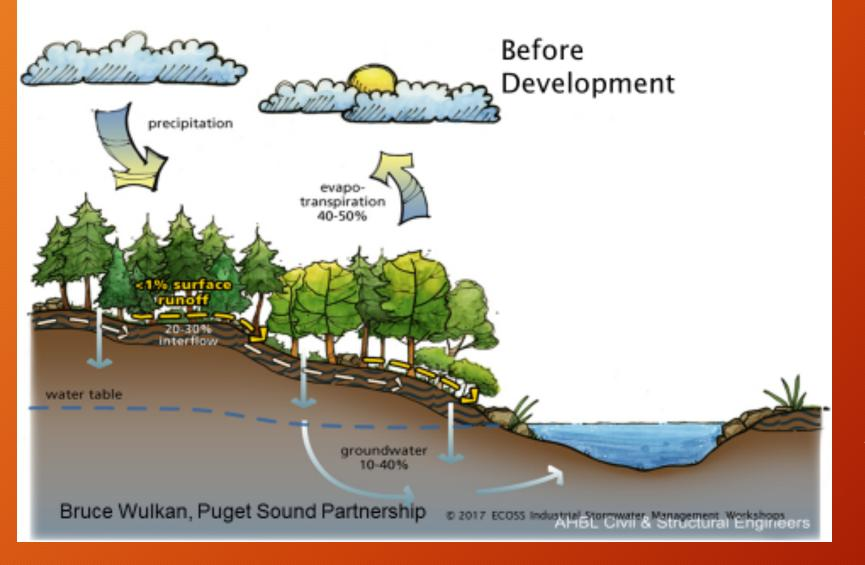


## USA EPA



Puget Sound Urban Tree Canopy and Stormwater Analysis

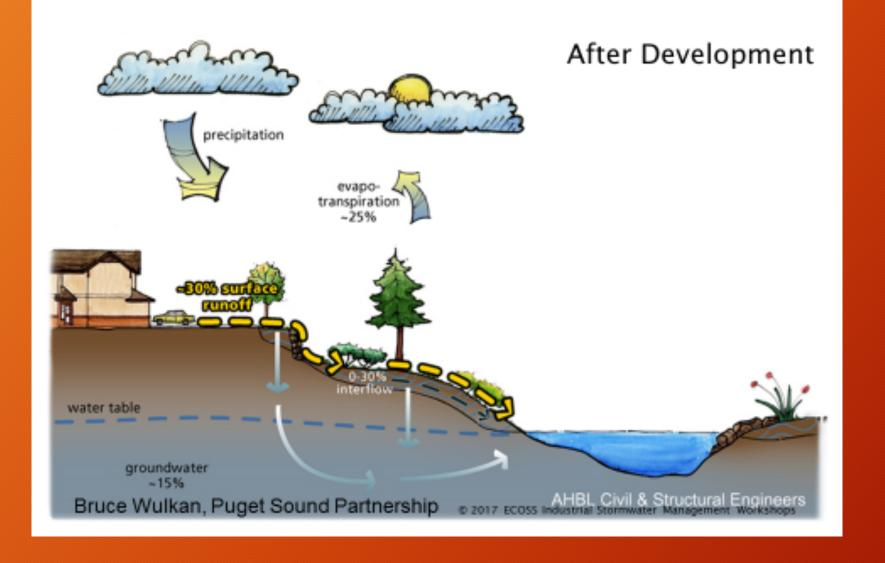
#### Problem: Development Alters Natural Hydrology



## Tree Canopy and water pollution

Ann Boyce, ECOSS

#### Problem: Development Alters Natural Hydrology




### Pre- and Post-Development -Alteration of the Landscape and Effects on Stormwater Runoff

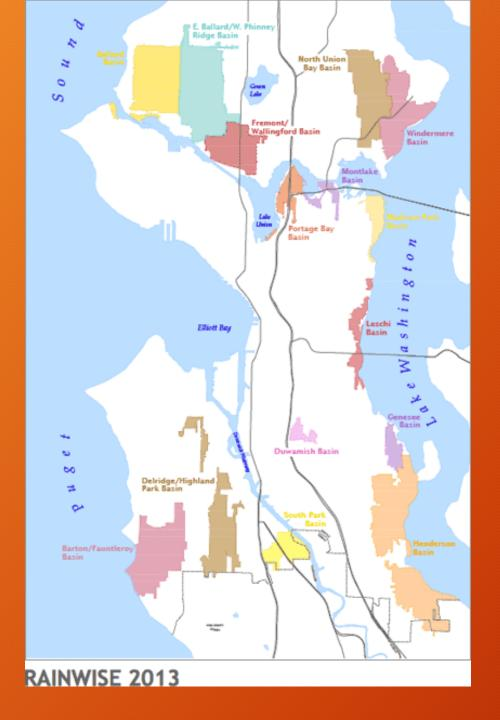


Photo credit: Keith Mountain

© 2017 ECOSS Industrial Stormwater Management Workshops



Rain gardens across south Seattle and King County



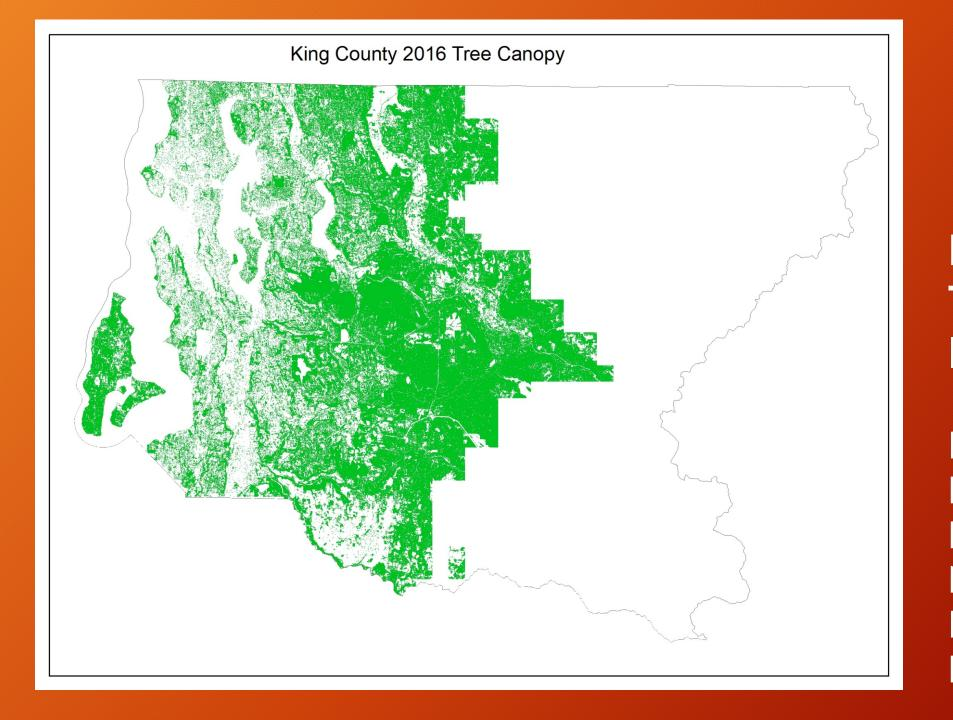
Rainwise program availability





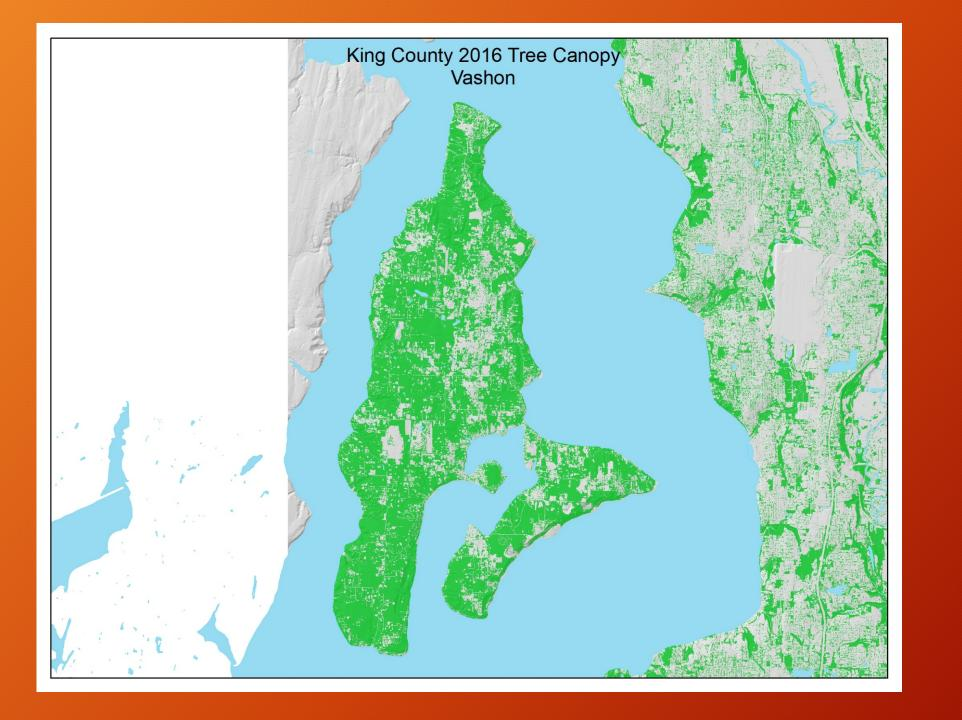
Tree planting along Parr Creek

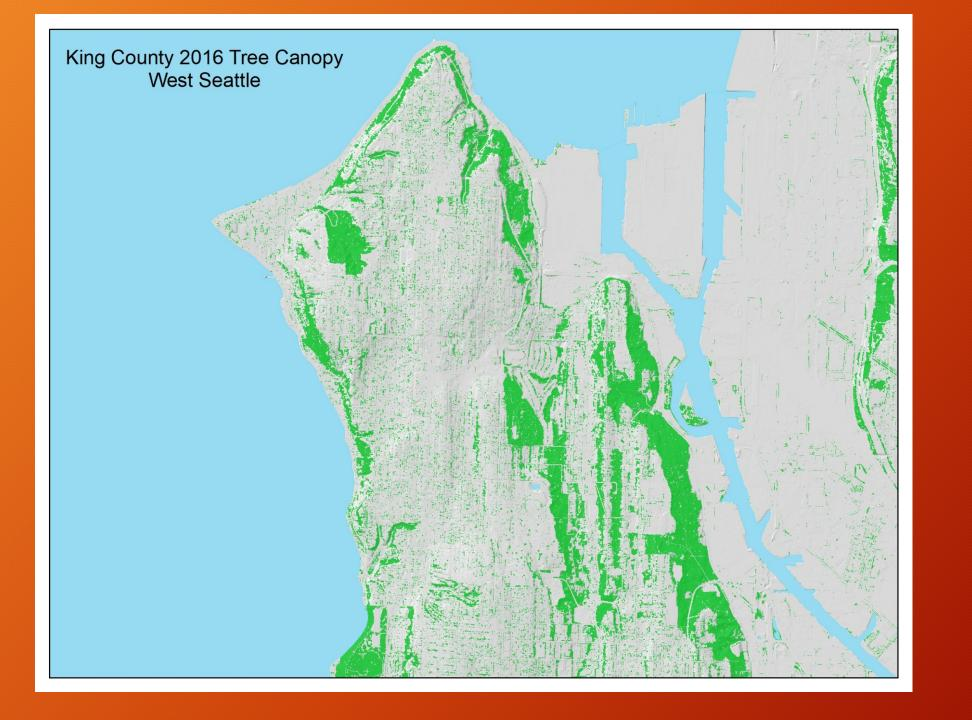
Andy Rheaume, Mayor, City of Bothell



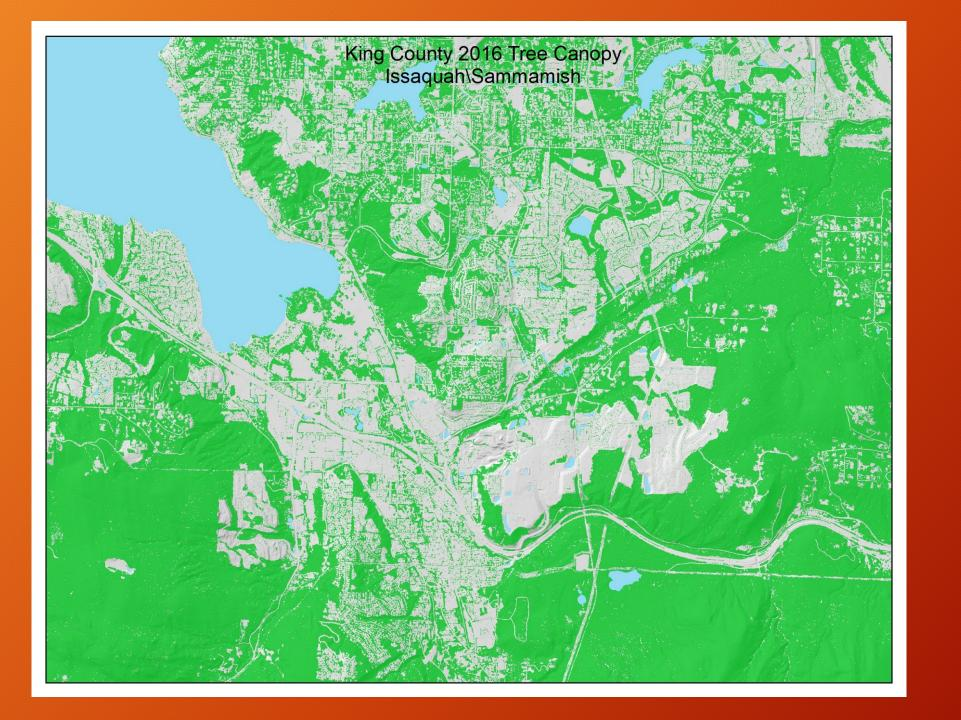
# King County Tree Canopy Intel

Richard Gelb, King County Department of Natural Resources and Parks

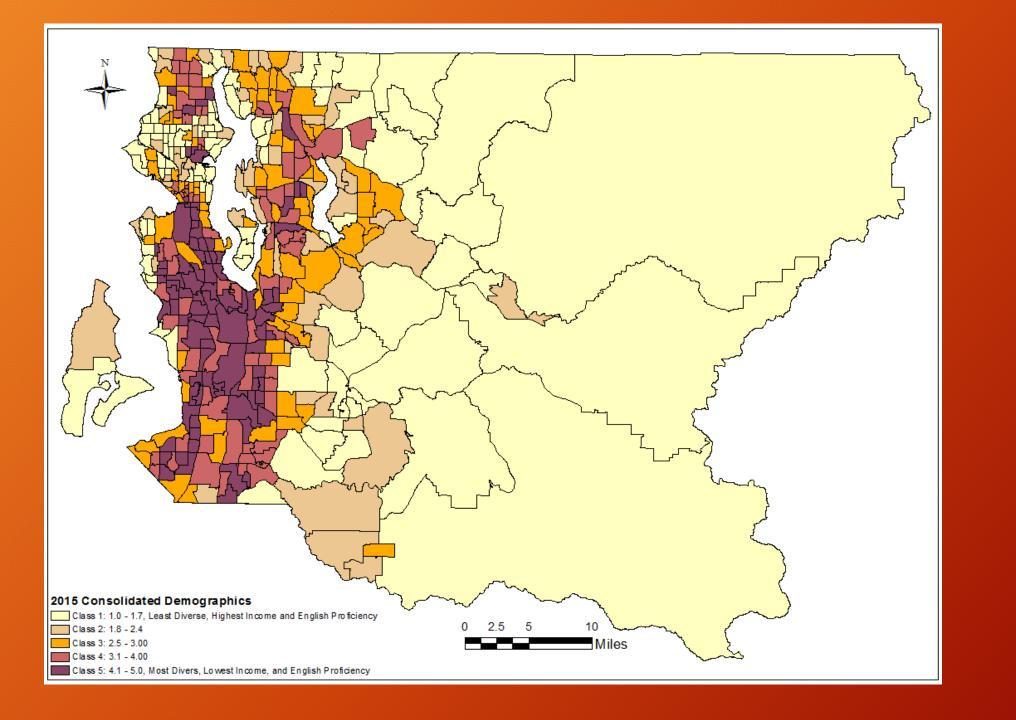


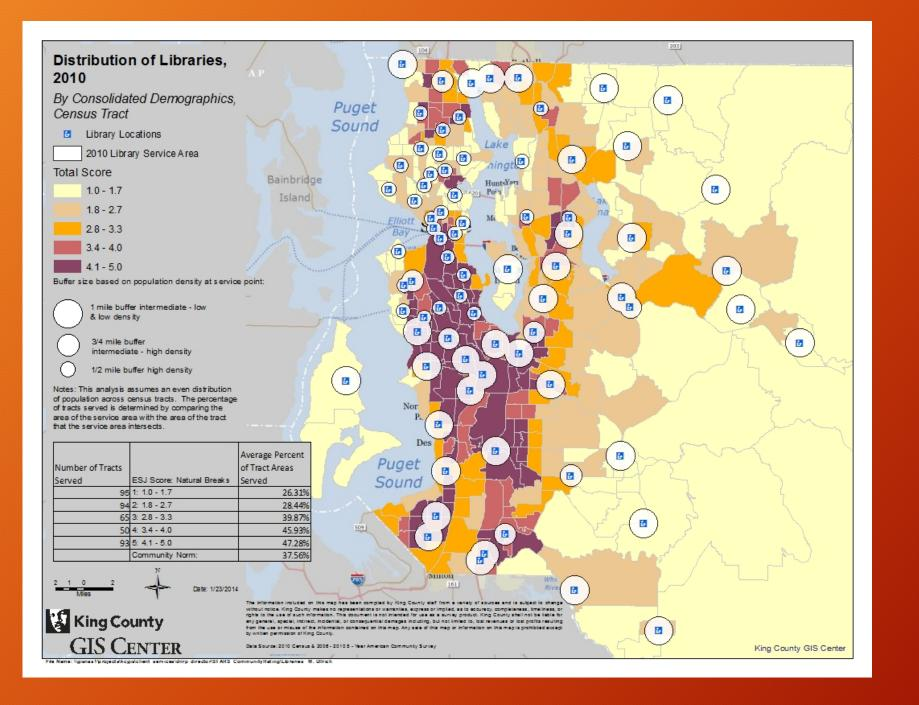


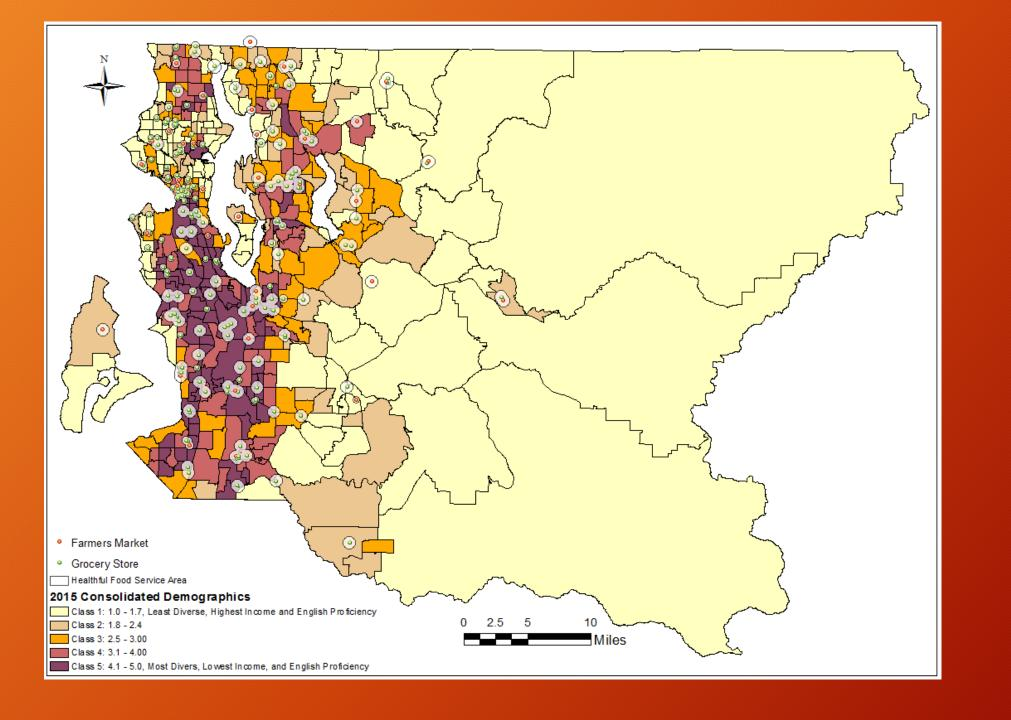


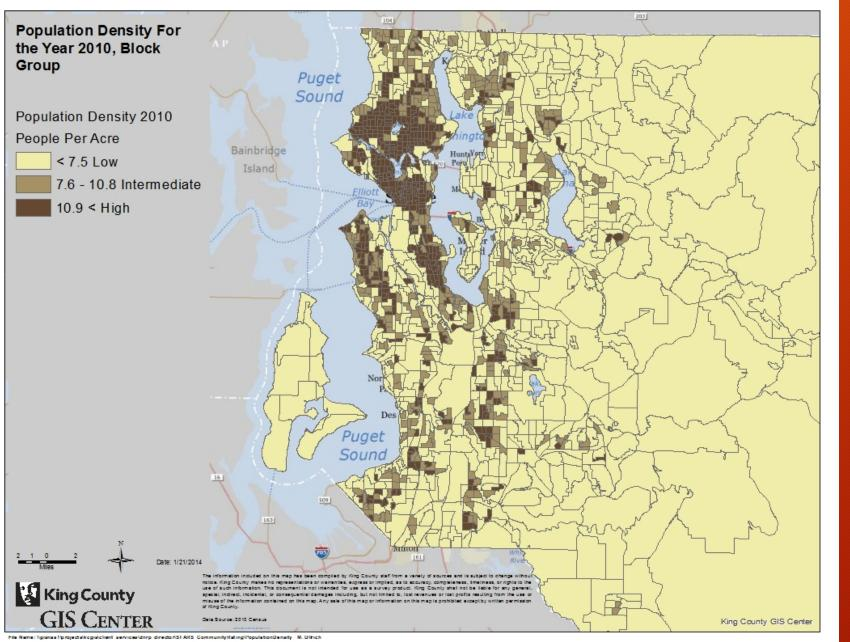


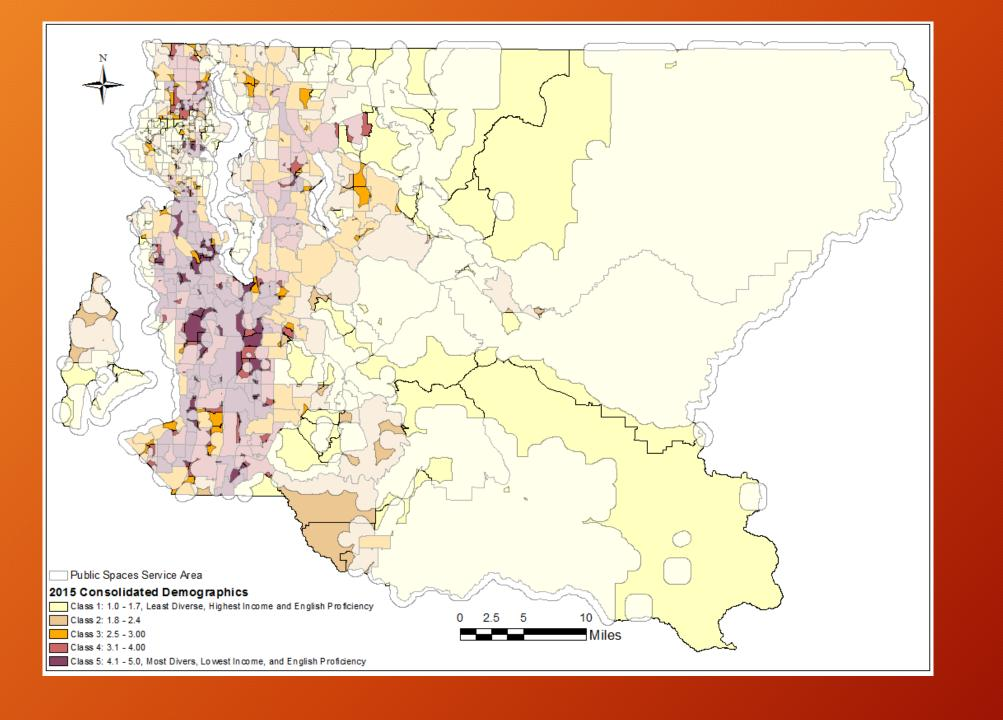


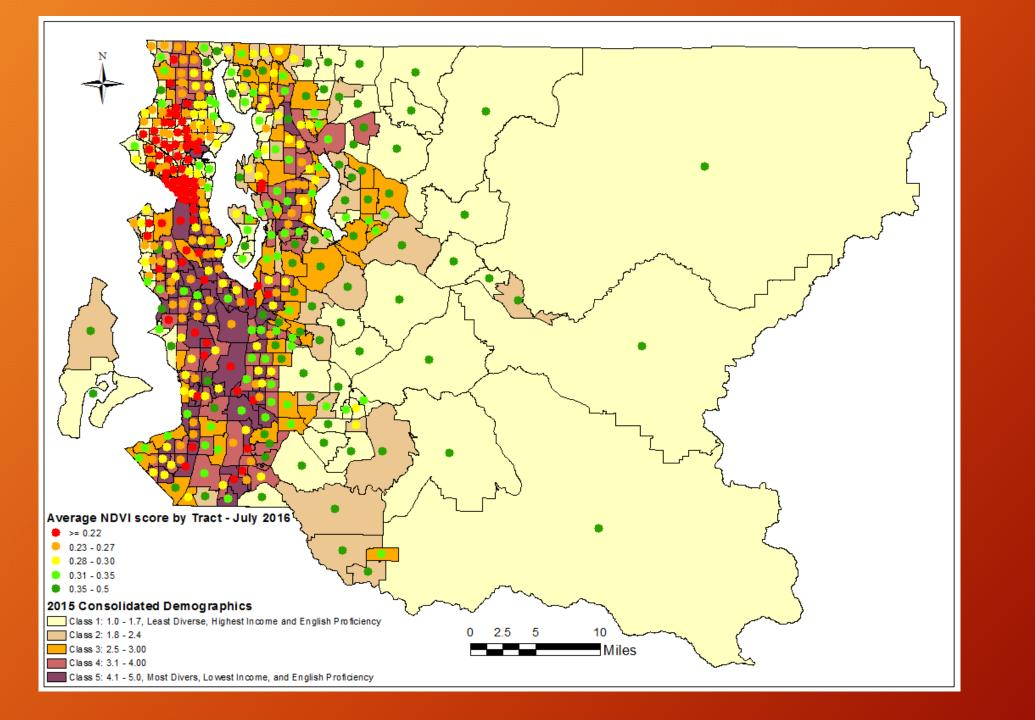


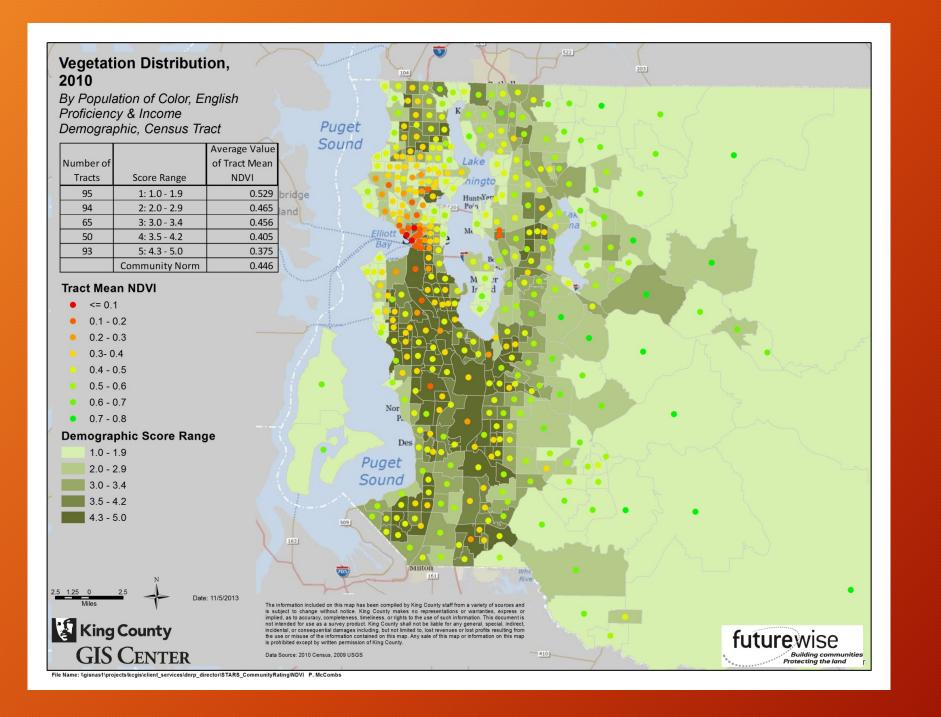


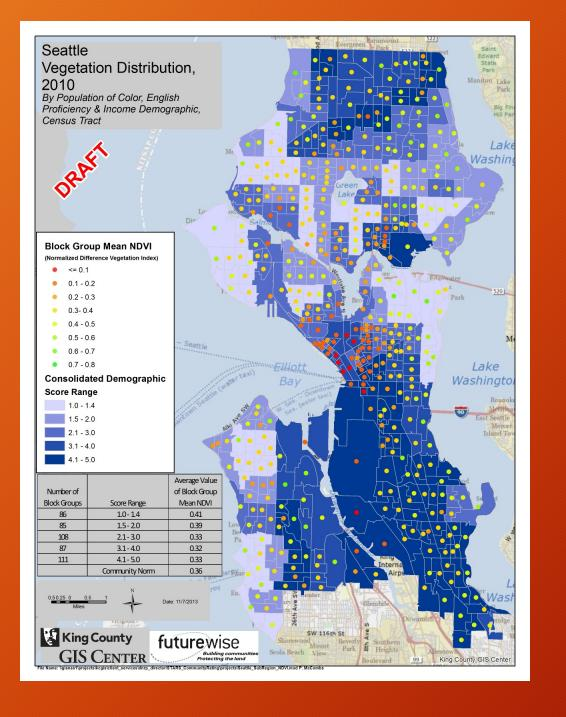




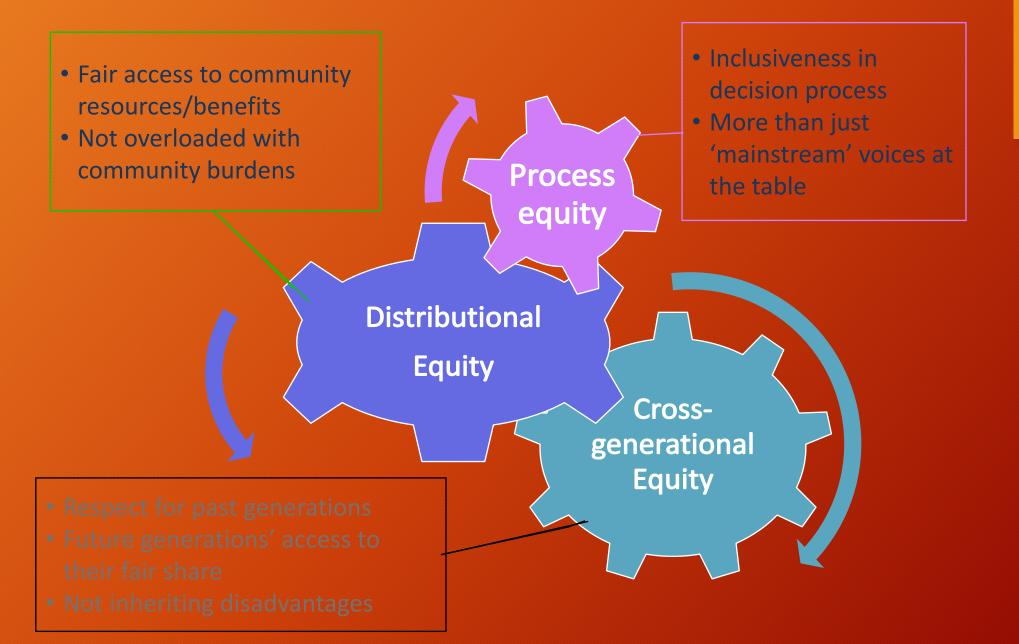


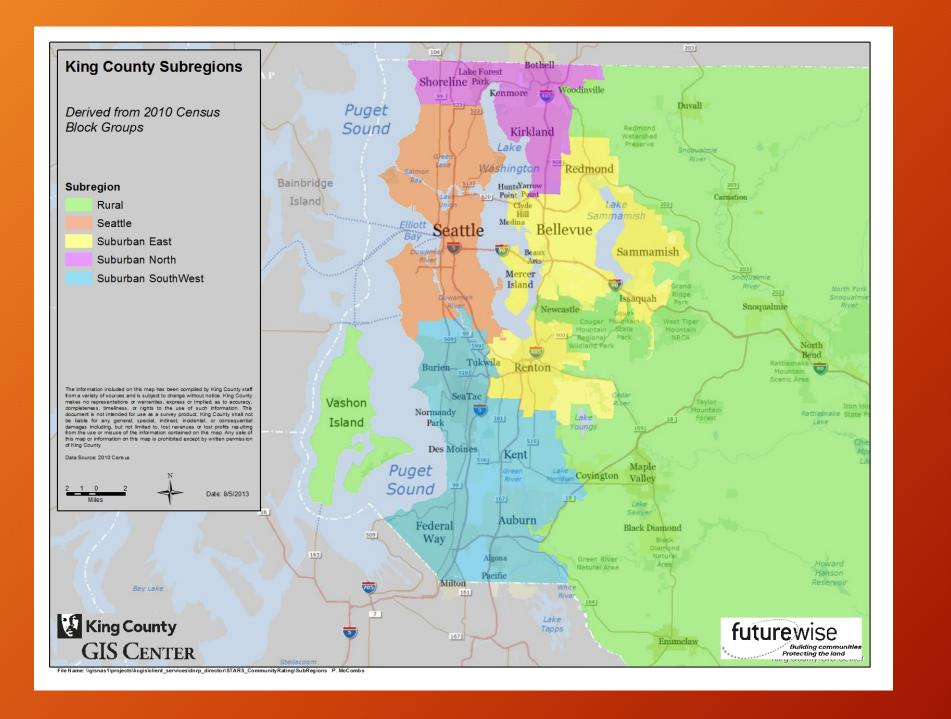






#### Equity and social justice dimensions





## Questions?